



FY2018 TNC Fire Numbers



The Nature Conservancy works to maintain fire's beneficial role in nature and improve fire safety.

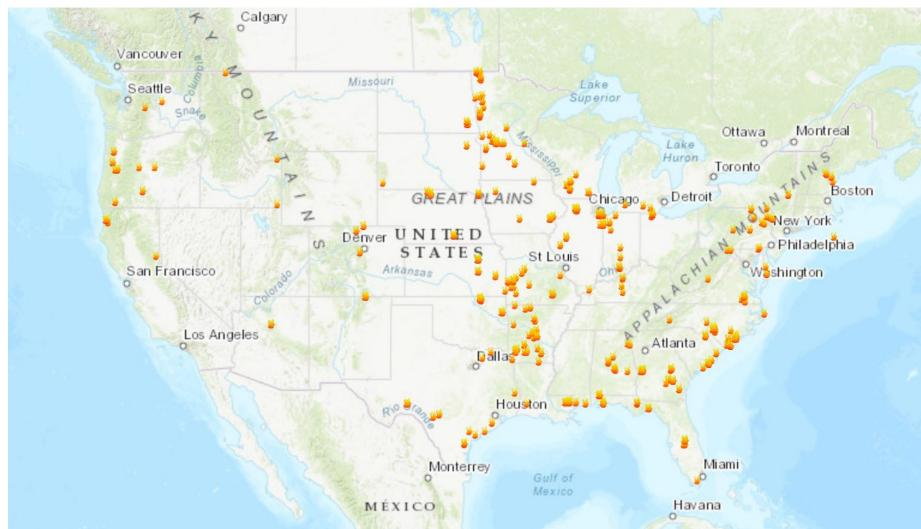
Annual Fire Numbers [43 US states] 119,633 acres, 641 burns 357,058 acres of burn assists 48 wildfires on TNC lands Africa- 250 acres training burns Australia- 3,233,000 acres burned

Data: B. Heumann and H. Montanye, Sept. 2018;

Photos: (Heumann) South Carolina 2018.







641 Planned Burns Average size - 198 acres

37 Non-broadcastburn events,e.g. pile burning





Beneficial fire- restoring nature



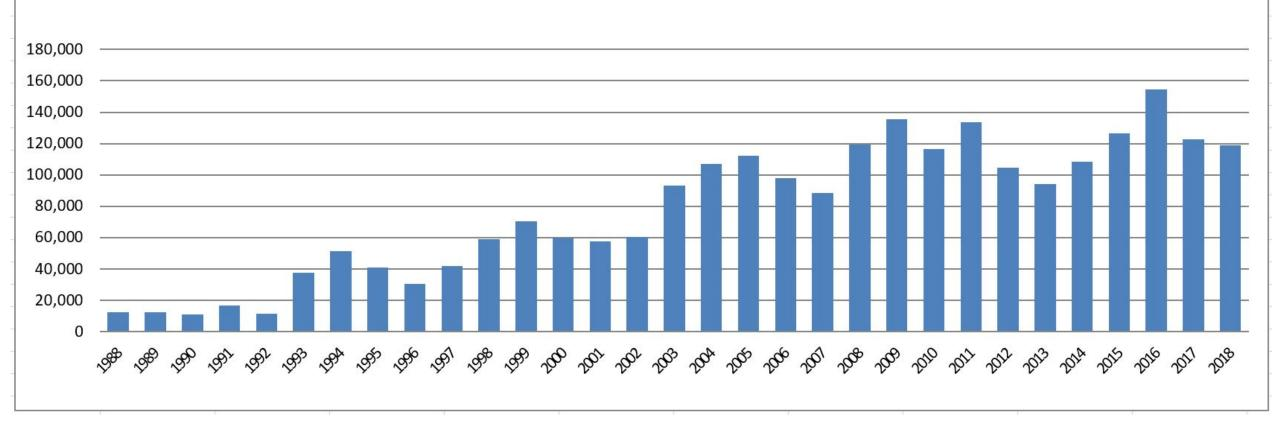


Fire-adapted: plants, animals, and habitat improved by fire





Prescribed Fire, U.S. Acres Burned by TNC 1988-2018







Top Ten States

Burn Acres				
State	Acres	Burns		
Oklahoma	22,107	25		
Florida	16,638	32		
Minnesota	9,926	51		
Missouri	8,411	33		
Kansas	7,595	18		
Louisiana	7,074	24		
Georgia	6,891	46		
Texas	5,220	20		
Arkansas	4,819	41		
South Carolina	4,038	20		

Number of Burns				
State	Acres	Burns		
Minnesota	9,926	51		
North Carolina	3,536	50		
Illinois	3,047	50		
Georgia	6,891	46		
Arkansas	4,819	41		
Missouri	8,411	33		
Florida	16,638	32		
Indiana	2,394	28		
Oklahoma	22,107	25		
Louisiana	7,074	24		

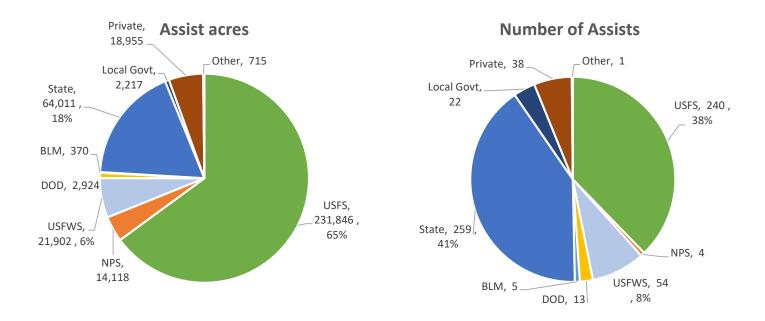
Burn Assists

State	Burns	Acres
Florida	65	101,691
Alabama	54	52,727
North Carolina	125	44,910
Georgia	59	24,560
South Carolina	37	22,490
Oklahoma	22	18,464
Minnesota	37	15,454
North Dakota	4	13,920
Kentucky	16	11,305
Virginia	20	8,377





US Burn Assists FY2018

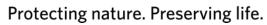


357,058 acres 636 burns in 35 states

Predominantly publicly funded projects for the reciprocal sharing of qualified personnel and burn equipment between conservation partners. Improving capacity, quality and safety of the work.



F





Reportable Incidents FY2018

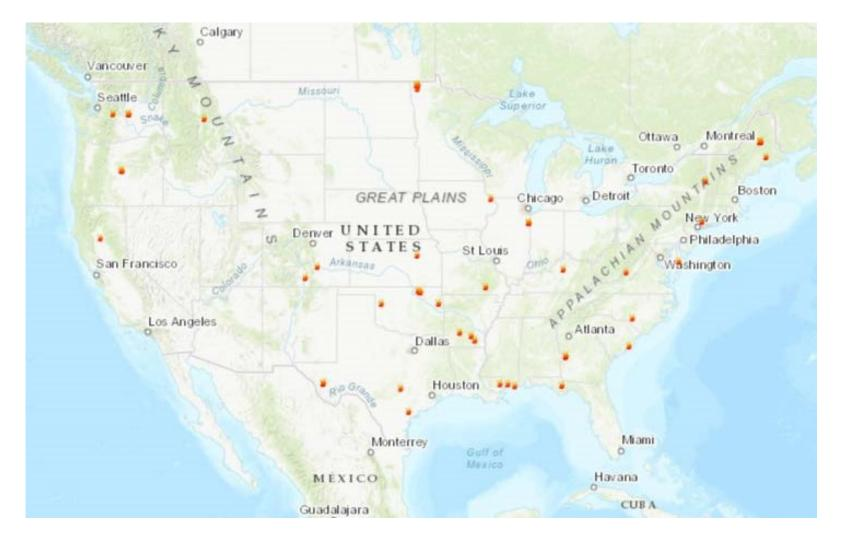
•	Escaped burn	1
•	spot fires off-property and quickly contained	6
•	Injury related incidents	3
	Cut arm	
	• Knee sprain (x2)	
•	Vehicle Accident	1
•	Wildfire	1
	(caused by misc. staff activity)	



=

Protecting nature. Preserving life.





48 Wildfires on TNC Lands in the US.

19,104 TNC acres total

Average size - 398 acres

Note- The second half of 2017 experienced extreme fire weather in the western US. A single wildfire in Montana burned 8,000 acres of TNC land.





Beneficial fire- fire safety



Prescribed Fire Training Exchanges and Cooperative Burning




Thinning and burning forest near communities

TNC, Fire Departments, and local landowners working together in new ways

Photos: (Chad Bladow) Washington 2018.







More Information:

Virgin Islands Hurricane Recovery (Nature.org Stories in the Caribbean)

2017 Hurricane Response

- US Virgin Islands impacted (Sept)
- 21 Conservation staff from 12 states
- 3 fire crews mobilized (Oct)
- Six weeks of recovery and cleanup

Challenges:

Travel restrictions/ complexity Physical effort in hot, humid weather Ever-changing conditions Supplies / Logistics

Wins:

Preserves repaired and reopened Streams cleared, flooding reduced One Conservancy response to needs

Photos by TNC





For Questions Contact:

Blane Heumann

Director of Fire Management bheumann@tnc.org +1 (929) 279-3473 (Office)



Photo by Trey Davis

More Information:

Maintaining Fire's Natural Role

(www.nature.org - how we work)

Fire & Landscapes (conservationgateway.org)

Fire Management Manual (TNC)

(www.tncfiremanual.org)